Online Data Reports

Property Report For:

5845 W 78TH PL Los Angeles, CA 90045

Prepared On:

May 29, 2024

Report Link

YOU MAY NOT USE OUR SERVICE OR THE INFORMATION IT PROVIDES TO MAKE DECISIONS ABOUT CONSUMER CREDIT, EMPLOYMENT, INSURANCE OR TENANT SCREENING. BECAUSE ERRORS CAN OCCUR WITH ANY DATA SOURCES, WE CANNOT GUARANTEE THE ACCURACY OF THE DATA WE PROVIDE.

5845 W 78th Pl

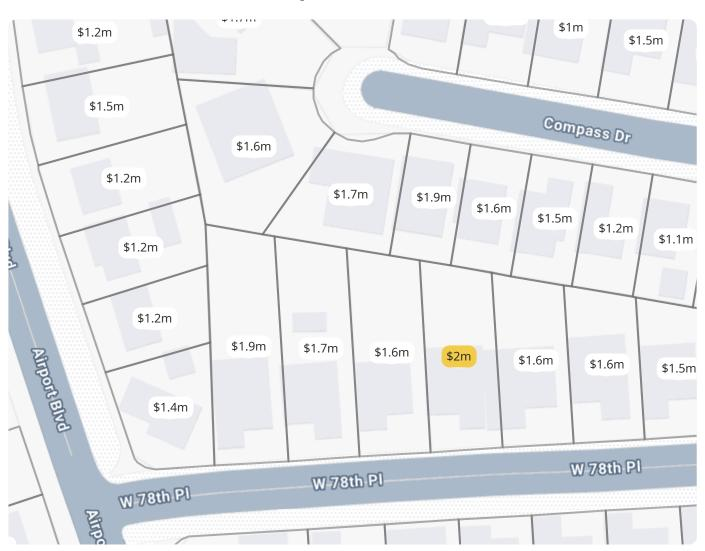
Los Angeles, CA 90045 (Los Angeles County)

Estimated Value

\$1.91M - \$2.11M

Constructed in 1950 Residential
3,078 sq. ft. living area
4 bedrooms
4 bathrooms

Satellite View & Map





Gerri Barbara Siegel

70 Years Old

Dates at Location: 10/30/1991 to 05/28/2024

David H Siegel

70 Years Old

Dates at Location: 01/01/1980 to 05/28/2024

<u>Deanna S Siegel</u>

30 Years Old

Dates at Location: 11/01/2006 to 05/28/2024

Evan Jeffrey Siegel

27 Years Old

Dates at Location: 12/04/2015 to 05/28/2024

Judith H Siegel

97 Years Old

Dates at Location: 07/01/2020 to 09/01/2021

Sharon L Siegel

66 Years Old

Dates at Location: 08/06/2012 to 09/01/2021

Philip M Siegel

56 Years Old (Deceased 1984) Dates at Location: 07/01/2020

Michael Meblin Nunberg

71 Years Old

Dates at Location: 02/01/1980 to 01/23/2003

Barbara G Siegel

70 Years Old

Dates at Location: 10/30/1991 to 07/13/2001

Santos Orsi Molina

68 Years Old

Dates at Location: 12/04/1996



2018 - Present

Siegel Family Trust

Date of Purchase August 2018

1993 - 2018

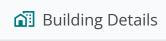
David H Siegel, Gerri Siegel

Date of Purchase November 1993

(i) N/A - 1993

D H Siegel

Property Details



Overall Attributes

Number Of Stories

1

Year Built

1950

Room Count

Total Room Count

A 4

Bedrooms

₽ 4

Bathrooms

1 4

Other Details

Air Conditioning Type

Yes

Heating

Central

Fire Sprinklers

No

Pool

SPA/HOT TUB (Only)

Legal Description

9 15001, 331 46



Legal Description

9 15001331 469 15001331 46

County Land Use Code

06037

Type Of Deed

Deed Of Trust

Land SqFt 8,628 sq. ft.

Lot Depth 148 ft.

Assessed Year

2023

Land Value

167937

Parcel Number

4105-012-006

GEOID

06037276000

Land Use Code

Single Family Residence

County

Los Angeles

Coordinates

33.968193, -118.385285

Land Acres

0.20 acres

Lot Width

58 ft.

Assessed Value

532246

Improvements Value

364309


Tract Name

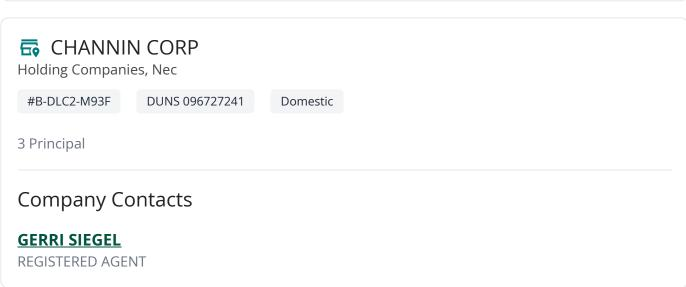
Census Tract 2760


Qualified GEOID

1400000US06037276000

Businesses At This Address







➤ Show 9 More Businesses

III Home Value

\$2,014,000

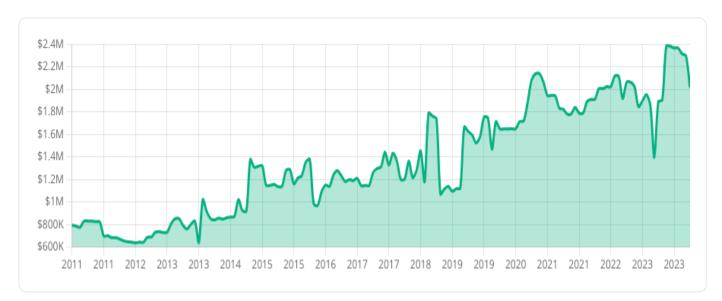


Last Updated 04-26-2024

\$1,913,300 -\$2,114,700 Probable Market Range -12.3%

Change from last year

Historical Market Value



Date 2024-04	Total Value \$2,014,000	Change -14.9%	
Date 2023-12	Total Value \$2,366,500	Change +17.0%	
Date 2022-12	Total Value \$2,022,000	Change +7.0%	
Date 2021-12	Total Value \$1,890,250	Change -8.4%	
Date 2020-12	Total Value \$2,063,750	Change +20.5%	
Date 2019-12	Total Value \$1,713,000	Change +50.4%	
Date 2018-12	Total Value \$1,139,000	Change -4.9%	
Date 2017-12	Total Value \$1,198,000	Change +0.8%	

Date 2016-12	Total Value \$1,189,000	Change -12.1%	
Date 2015-12	Total Value \$1,353,000	Change +2.7%	
Date 2014-12	Total Value \$1,316,900	Change +54.8%	
Date 2013-12	Total Value \$850,579	Change +16.6%	
Date 2012-12	Total Value \$729,539	Change +6.8%	
Date 2011-12	Total Value \$683,178	Change -	



Nearest Sex Offenders



Anthony D Crane Black, Male 0.3 miles away

Assault With Intent To Commit A Specified Sex Offense, Oral Copulation With A Minor Under 14 Years Of Age Or By Force Or Fear, Prior Code: Sexual Penetration Of Victim With Foreign Object By Force



James Allen Mckay 38, White, Male 1.5 miles away

11-37-1.10 - Sex Offender Registration Violation



James Yvon Cloutier White, Male 1.5 miles away

Lewd Or Lascivious Acts With A Child Under 14 Years Of Age



Lee Edward Lark Black, Male 1.6 miles away

Possess Or Control Obscene Matter Depicting Minor In Sexual Conduct



Matthew Jr Braun Black, Male 1.6 miles away

Assault With Intent To Commit A Specified Sex Offense



Kossy L Smith Black, Male 1.7 miles away

Rape By Force Or Fear, Sexual Penetration Of Victim With Foreign Object, Oral Copulation With A Minor Under 14 Years Of Age Or By Force Or Fear





(February 05, 2021

Deed Of Trust

Residential

Conventional



David H Siegel, Gerri Siegel

Lender

Mortgage

Bank

\$51,281

County Records

APN#

Document Type

County

4105-012-006

Deed Of Trust

Los Angeles

Purchase Type Mortgage

Title Records

Transaction Id 307929349

Mortgages Records

Term

Term Date

Lender Name

15 years

05/01/2026

Wells Fargo Bank Na

Lender Address

Document Number

Instrument Number

Sioux Falls, SD

0000646627

110646627

Buyer Records

Vesting Changes



(**1**) August 13, 2018

Quit Claim Deed

Residential

Arms-Length



♠ Seller

David H & Gerri Siegel



Siegel Family Trust

County Records

APN # Document Type County

4105-012-006 Quit Claim Deed Los Angeles

Document # Purchase Type

0000852920 852920 Transfer

Title Records

Transaction Id Company Code 796361478 Attorney Only 5421

Tract Lot Plat Map Book

15001 9 331

Plat Map Page

46

Buyer Records

Vesting Changes
Revocable Trust



Deed Of Trust

Residential

B Buyer

David H Siegel, Gerri Siegel

Lender Mortgage
Federal Savings Bank (FSB) \$169,000

County Records

APN # Document Type County

4105-012-006 Deed Of Trust Los Angeles

Document # Purchase Type 0002536535 Mortgage

Title Records

Transaction Id Company Code
101749986 Equity Title/america Llc 18377

Mortgages Records

Rate Type Adjustable Rate Lender Name Washington Mutual Fsb Lender Address Stockton, CA

Document Number 0002536535

Buyer Records

Vesting Changes

(🖬) July 07, 2014

Deed Of Trust

Residential



David H Siegel, Gerri Siegel

Lender Federal Savings Bank (FSB) Mortgage

\$232,000

County Records

APN#

Document Type

County

4105-012-006

Deed Of Trust

Los Angeles

Document # 0002186122 Purchase Type Mortgage

Title Records

Transaction Id 64264122

Company Continental Code 5782

Mortgages Records

Rate Type

Book

Lender Name

Adjustable Rate

4105

Cenfed Bank

Document Number 0002186122

Buyer Records

Vesting Changes



(**i**) July 07, 2014

Deed Of Trust



David H Siegel, Gerri Siegel

Lender Mortgage
Mortgage Company \$225,000

County Records

APN # Document Type County

4105-012-006 Deed Of Trust Los Angeles

Document # Purchase Type 0000287695 Mortgage

Title Records

Transaction Id Company Code 66235461 Old Republic Title 104

Mortgages Records

Rate Type Book Lender Name

Fixed Rate 4105 Spectrum Home Loans Inc

Document Number 0000287695

Buyer Records

Vesting Changes

(iii) October 17, 2007

Deed Of Trust

Residential



David H Siegel, Gerri Siegel

5845 W 78th Pl

Lender Mortgage
Funding/Finance Company \$113,000

County Records

APN # Document Type County
4105-012-006 Deed Of Trust Los Angeles

Document # Purchase Type 0002408399 Mortgage

Title Records

Transaction Id Company Code 227828473 Equity Title Company 3856

Tract Lot Plat Map Book

15001 9 331

Plat Map Page

46

Mortgages Records

Rate Type Lender Name Lender Address
Fixed Rate Pacific Coast Lending Agoura Hills, CA

Document Number 0002408399

Buyer Records

Vesting Changes

November 08, 1993

Quit Claim Deed

Residential

☆ Seller

D H Siegel

Buyer

David H Siegel, Gerri Siegel

County Records

APN # Document Type Book 4105-012-006 Quit Claim Deed 4105

County Document # Purchase Type
Los Angeles 0002186121 Transfer

Title Records

Transaction Id Company 64264121 Unknown

Buyer Records

Vesting Changes



Most Recent Tax Assessment (2023)

\$532,246

Total Value

\$167,937Land Value

\$364,309Improvement Value

\$6,712

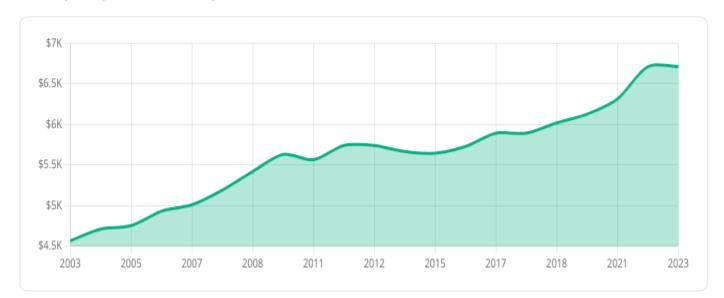
Property Tax

1.26% Tax Rate

+6.3%

Change from last year

Property Tax History



Year 2023	Property Tax \$6,712	Change +6.3%
Land \$167,937	Additions + \$364,309	Assessment = \$532,246
Year 2021	Property Tax \$6,313	Change +3.1%
Land \$161,417	Additions + \$350,163	Assessment = \$511,580
Year 2020	Property Tax \$6,126	Change +1.8%
Land \$159,762	Additions + \$346,573	Assessment = \$506,335
Year 2019	Property Tax \$6,018	Change +2.2%
Land \$156,630	Additions + \$339,778	Assessment = \$496,408

Year 2018	Property Tax \$5,891	Change 0.0%
Land \$153,559	Additions + \$333,116	Assessment = \$486,675
Year 2017	Property Tax \$5,891	Change +2.9%
Land \$150,549	Additions + \$326,585	Assessment = \$477,134
Year 2016	Property Tax \$5,727	Change +1.5%
Land \$147,598	Additions + \$320,182	Assessment = \$467,780
Year 2015	Property Tax \$5,644	Change -0.4%
Land \$145,381	Additions + \$315,373	Assessment = \$460,754
Year 2014	Property Tax \$5,664	Change -1.3%
Land \$142,534	Additions + \$309,196	Assessment = \$451,730
Year 2013	Property Tax \$5,739	Change 0.0%
Land \$141,890	Additions + \$307,799	Assessment = \$449,689
Year 2012	Property Tax \$5,739	Change +3.2%
Land \$139,108	Additions + \$301,764	Assessment = \$440,872
Year 2011	Property Tax \$5,563	Change -1.2%
Land \$136,381	Additions + \$295,848	Assessment = \$432,229
Year 2010	Property Tax \$5,629	Change +3.9%
Land \$135,362	Additions + \$293,637	Assessment = \$428,999
Year	Property Tax	Change

2009	\$5,418	+4.4%
Land	Additions	Assessment
\$135,684	+ \$294,335	= \$430,019
Year 2008	Property Tax \$5,188	Change +3.6%
Land	Additions	Assessment
\$133,024	+ \$288,564	= \$421,588
Year 2007	Property Tax \$5,008	Change +1.6%
Land	Additions	Assessment
\$130,416	+ \$282,906	= \$413,322
Year 2006	Property Tax \$4,929	Change +3.7%
Land	Additions	Assessment
\$127,859	+ \$277,359	= \$405,218
Year 2005	Property Tax \$4,751	Change +0.9%
Land	Additions	Assessment
\$125,352	+ \$271,921	= \$397,273
Year 2004	Property Tax \$4,709	Change +3.2%
Land	Additions	Assessment
\$122,895	+ \$266,590	= \$389,485
Year	Property Tax	Change
2003	\$4,565	-
Land	Additions	Assessment
\$120,643	+ \$261,704	= \$382,347



No Building Permits found



No Foreclosures found